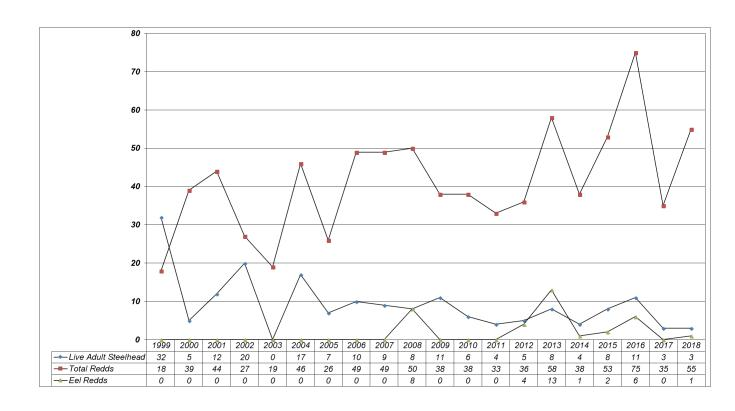
LINCOLN SOIL & WATER CONSERVATION DISTRICT

MID COAST STEELHEAD SPAWNING SURVEYS

1999 TO 2018

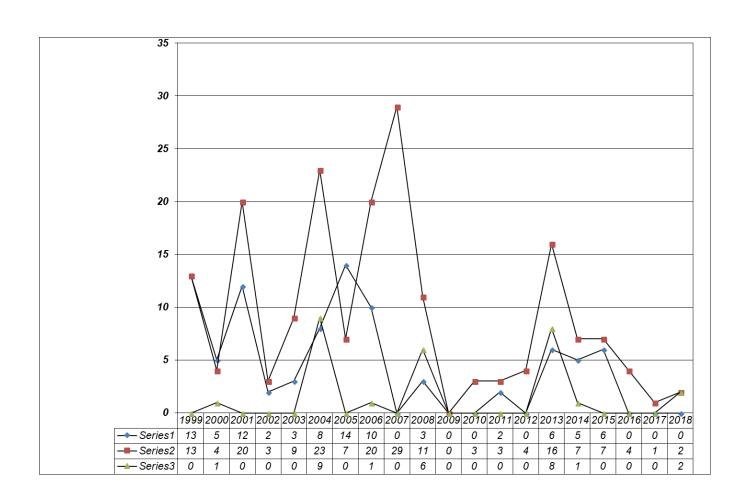
Salmon River

Deer Cr to Prairie Cr Steelhead 1999 – 2018



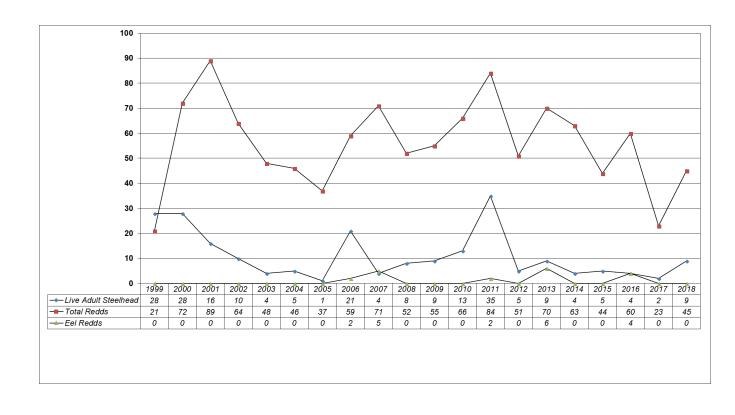
Salmon River

Willis Cr to Curl Cr (Hatchery upstream ¼ mile) Steelhead 1999 – 2018



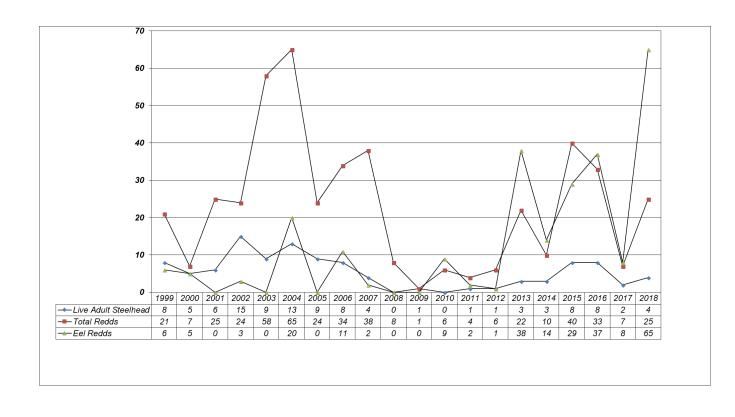
Trout Creek

Falls up to 1 mi Steelhead 1999 – 2018



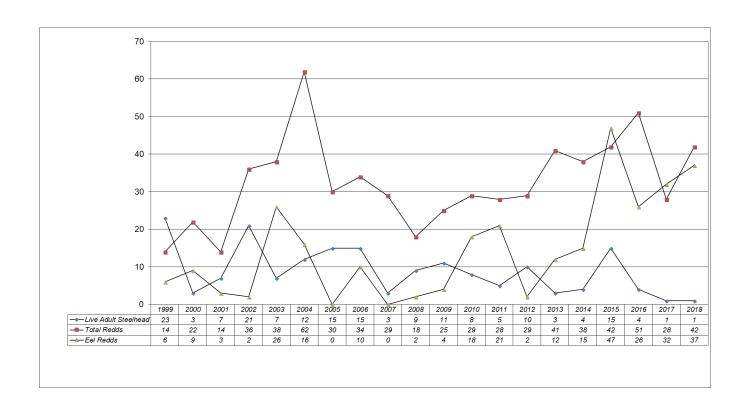
Cedar Creek

Mouth 1.6 mile to Bridge Steelhead 1999 – 2018



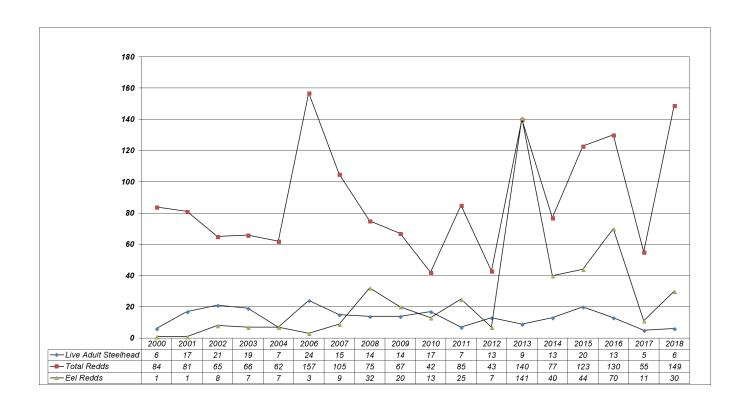
Euchre Creek

Mouth up 1.25 mile Steelhead 1999 – 2018



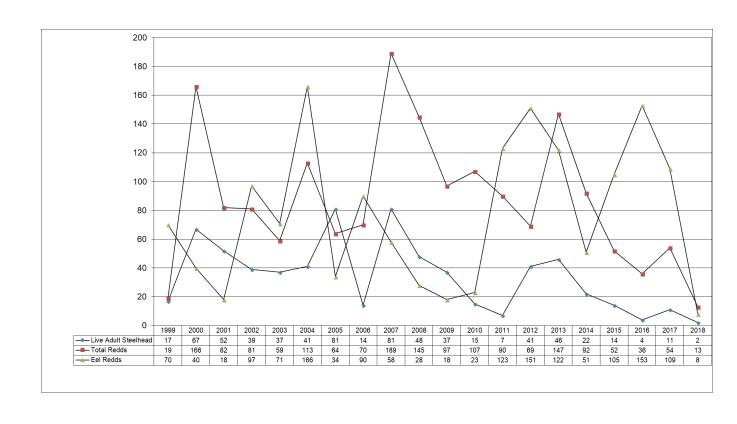
Drift Creek Siletz

Gordy Cr to Wildcat Cr Steelhead 2000 – 2018



Upper Yaquina

Hancock Bridge to Falls 2 miles Steelhead 1999 – 2018



North Beaver Creek

8 mile – 9 mile Steelhead 1997 – 2018

